
Downtown Ames Master Plan





Agenda for Today

Purpose

To present our findings; to diagnose the three systems of Downtown and to recommend the four focus areas for further study.

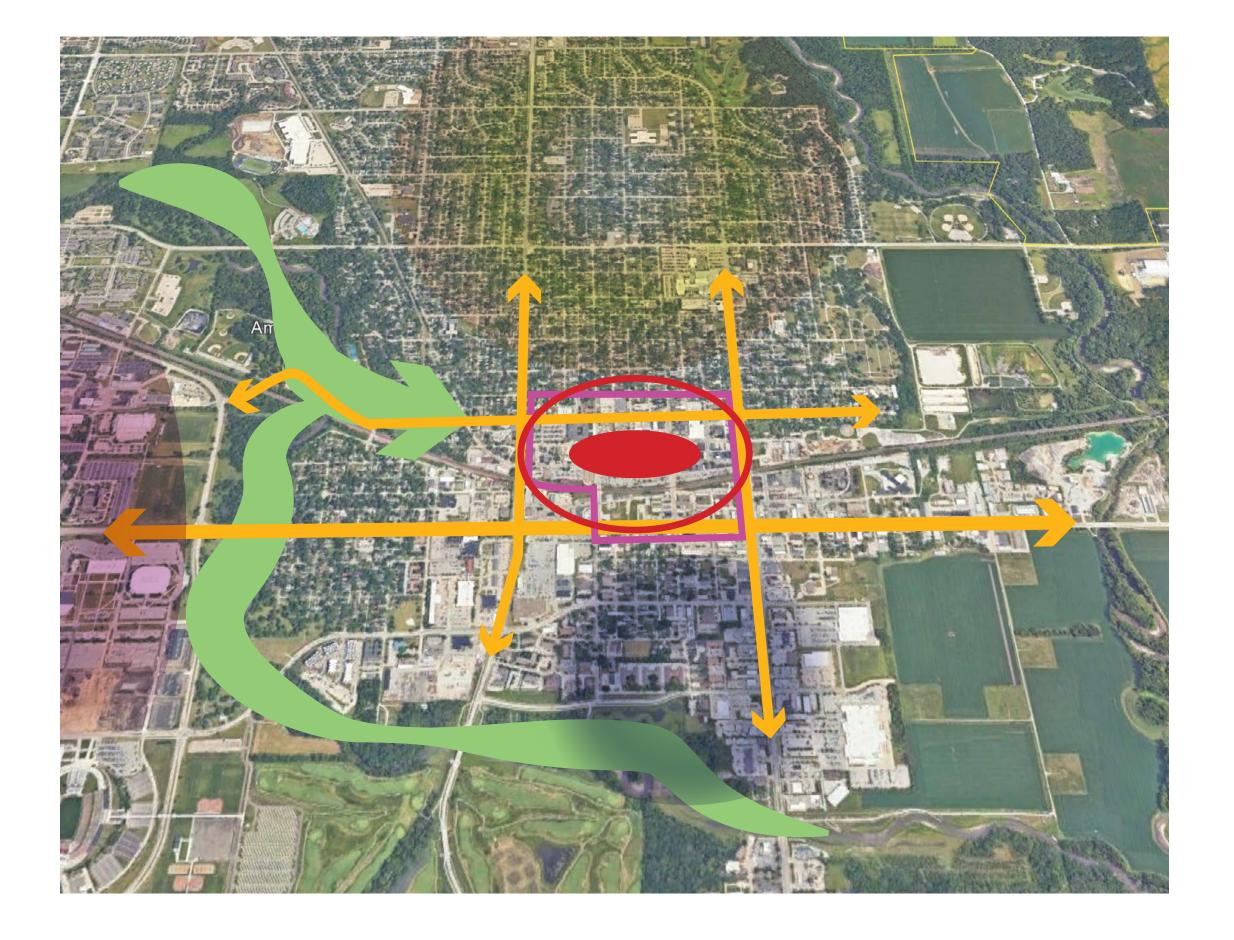
Agenda

- 1. What we have learned
 - a. Public Realm
 - b. Connectivity and transportation
 - c. Urban Form and Development
- 2. Key takeaways and opportunities
- 3. Recommended Focus Areas

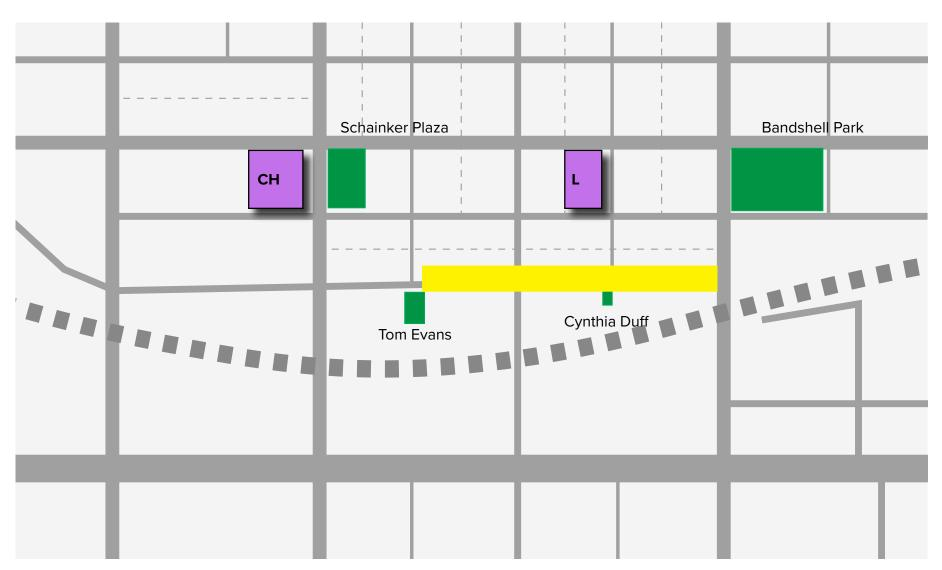
Context



Edges

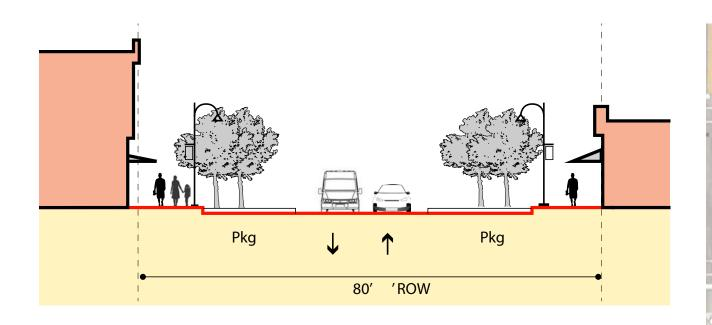



Overall Approach Built Form SYSTEMS Public Realm **INITIATIVE AREAS** Connectivity










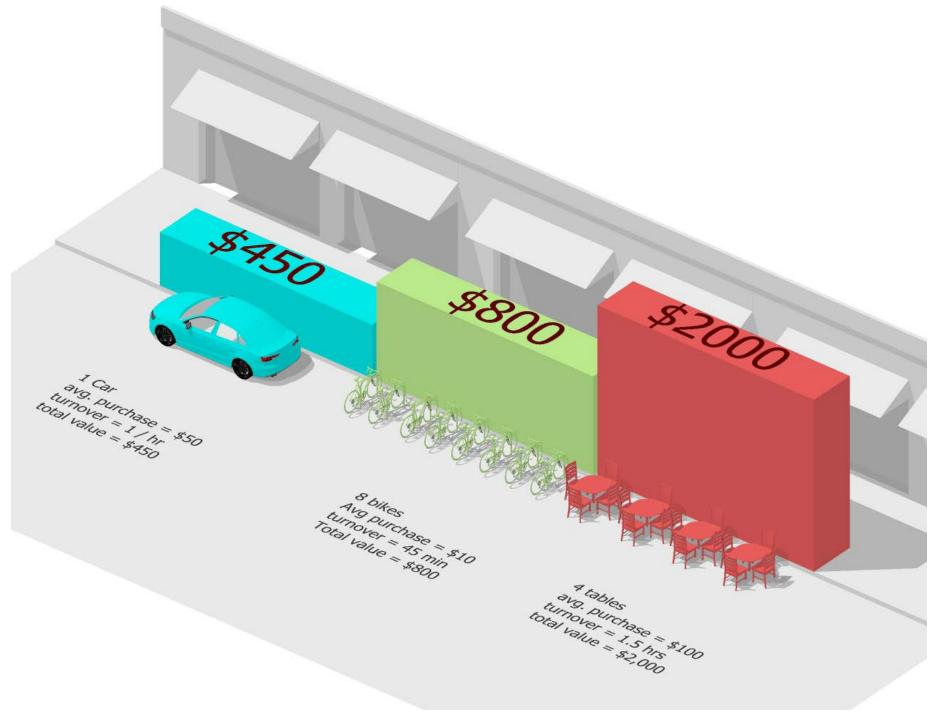




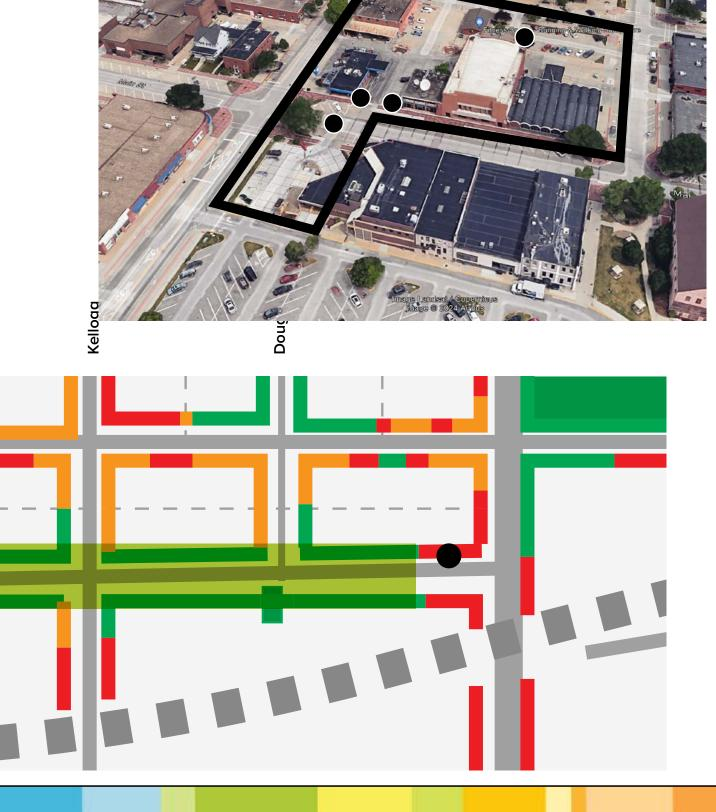
12' 52'



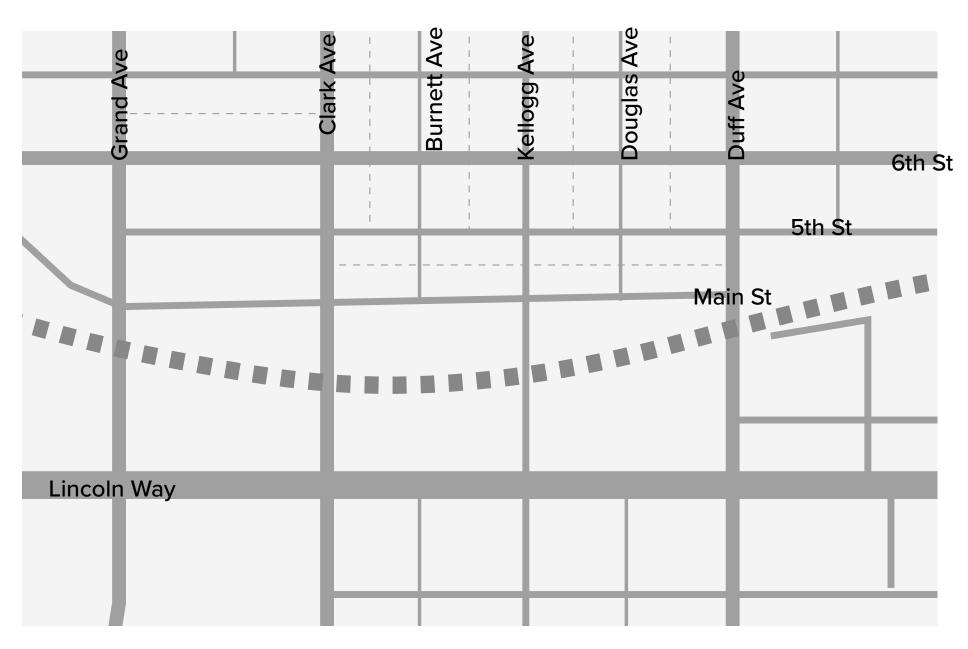






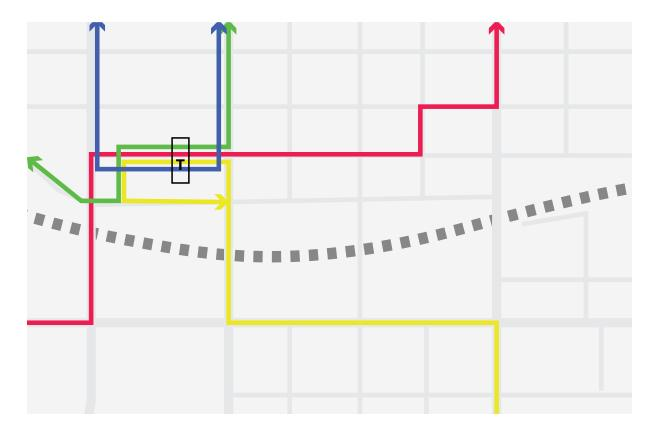


Transportation Connectivity and Access

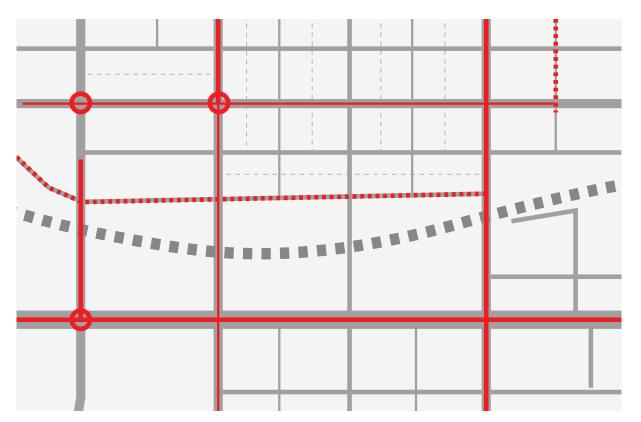


Street Grid

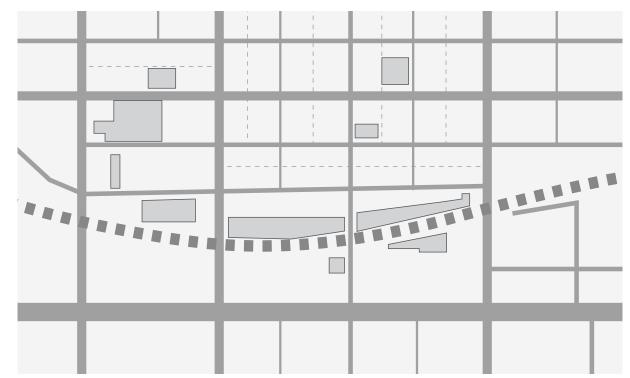
Transportation: Arrival



Transit: CyRide Routes



Cycling Routes and Trails

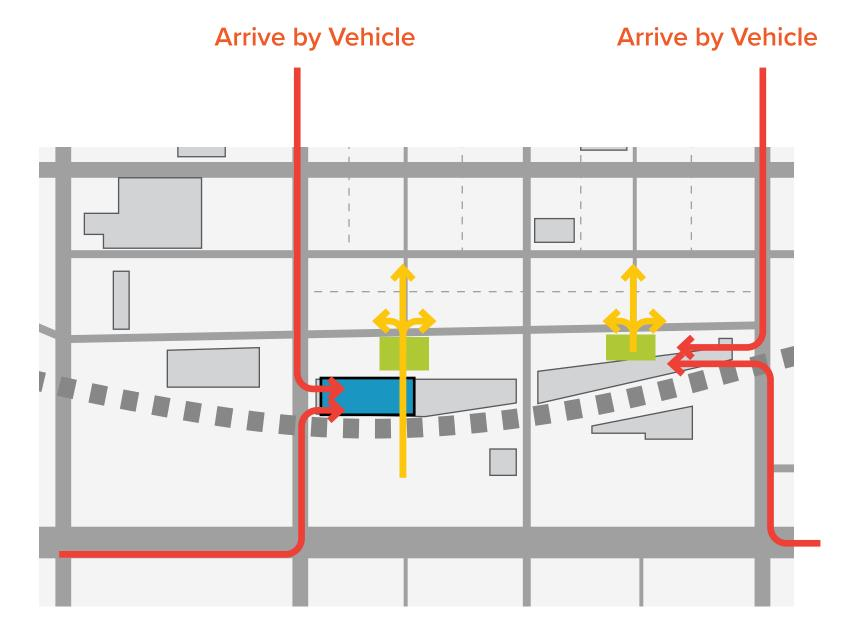


Parking

Transportation: Arrival



Mobility Hubs



Arrive by Vehicle Welcome, get oriented and enjoy on foot





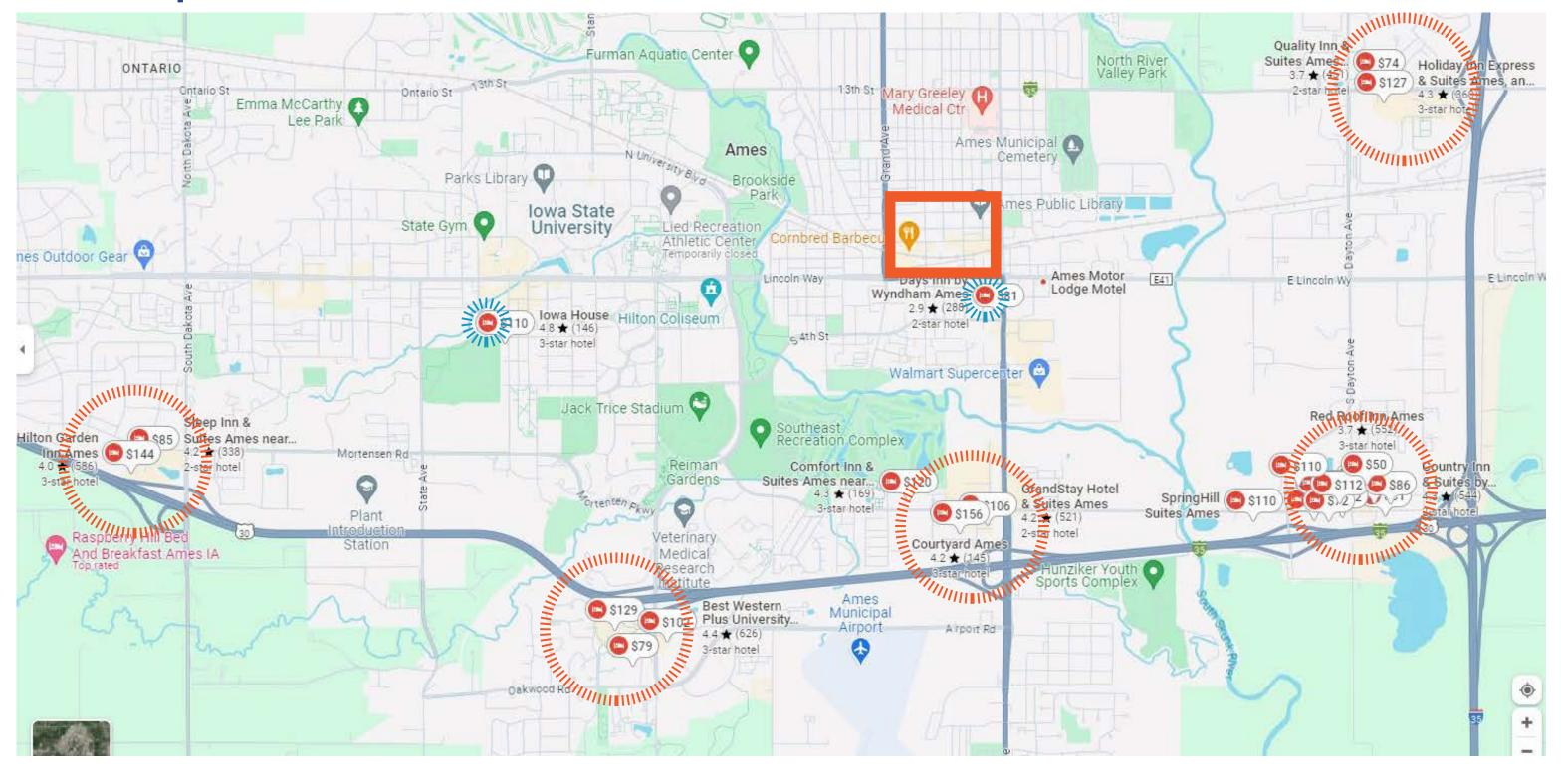
Mix of uses, but almost no housing

Community attractions and destinations

Unique retailers and restaurants

Missing:

hospitality/hotel evening / weekend venues





"Soft" / Susceptible to change

Main Opportunities

To **expand** the role of the public realm to be

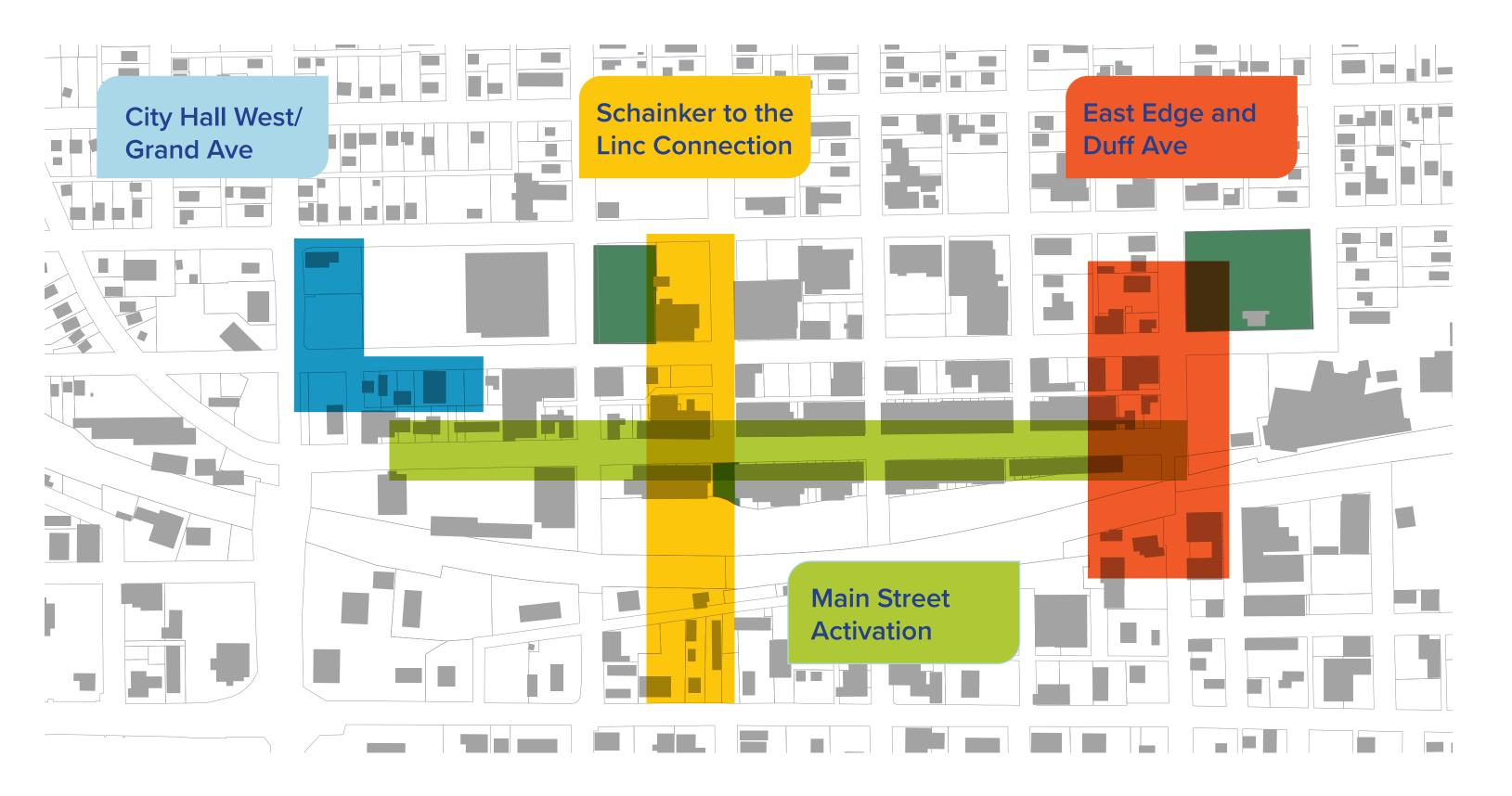
- -more welcoming to more people
- -to facilitate more events and program-ming
- to support business activity
- to connect across the tracks.

To re-design Main
Street as **THE signa- ture street** in Ames
whose primary purpose is to support
businesses, activity,
and gathering.

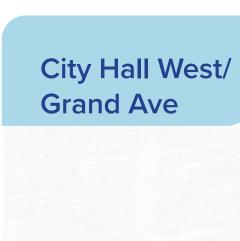
To transition Downtown into a full mixed-use neighborhood while also growing it into a regional destination for entertainment, food, and gathering.

To clean up the edges and fill in the voids surrounding the core of downtown.

Where









Housing on west edge City Hall Parking

Mobility hub with CyRide Transit

Housing of south side of 5th Street


Mid Block Link from 5th to Main Street to Cornbread



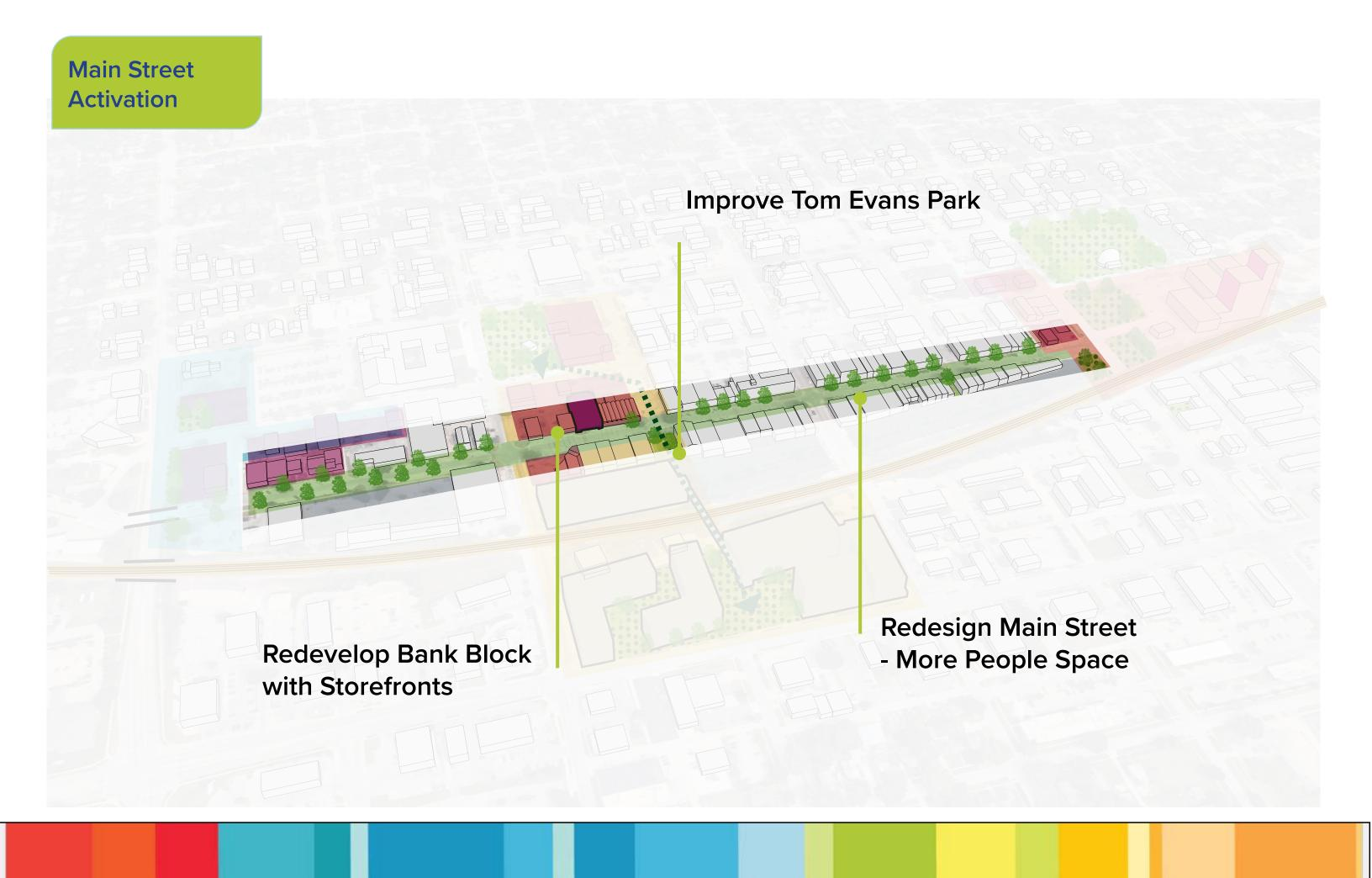
Schainker to the Linc Connection











Main Street Activation






Main Street Activation











East Edge and Duff Ave

